
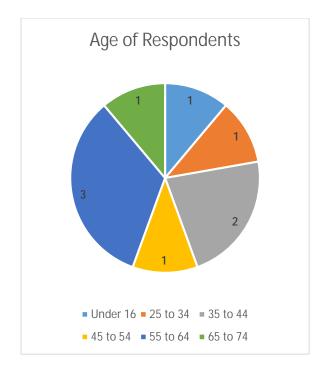
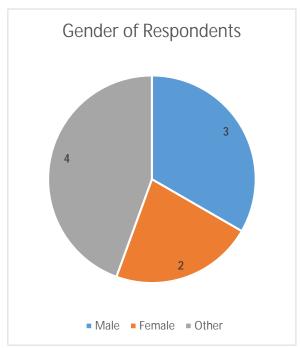
### How good is your place? Area wide engagement results using the Place Standard Tool

Between May and October 2019, the Community Planning Partnership (CPP) used







### Thematic areas by lowest score to highest score

Thematic Area	Average Score
Q3. Traffic and Parking	3.2
Q7. Facilities and Amenities	3.3
Q6. Play and Recreation	4.0
Q8. Work and Local Economy	4.0
Q9. Housing and Community	4.1
Q10. Social Contact	4.1
Q14. Influence and Sense of Control	4.1
Q4. Streets and Spaces	4.2
Q13. Care and Maintenance	4.2
Q2. Public Transport	4.8
Q5. Natural Space	4.9
Q1. Moving Around	5.1
Q11. Identity and Belonging	5.4
Q12. Feeling Safe	5.8

# Q1. Moving Around: Can I easily walk and cycle around using good-quality routes?

	9 responses in total – Average Score of 5.1									
Score of 1	Score of 2	Score of 3	Score of 4	Score of 5	Score of 6	Score of 7	No			
							response			

### Q2. Public Transport: Does public transport meet my needs?

	9 responses in total – Average Score of 4.8										
Score of 1	Score of 2	Score of 3	Score of 4	Score of 5	Score of 6	Score of 7	No				
							response				
0	0	2	1	4	1	1	0				
responses	responses	responses	responses	responses	responses	responses	responses				

### Comments

Bus service is OK, but not frequent enough.

Could do with more regular buses & later buses from Oban to the outskirts. Taxis are very expensive compared with other .48 ren7.2.8 (a)13.6 (r)3.1 (b)5.2 (u)3- (o)-3.6 82.7 (xi)2.7 (s)12.6 (a)

# Q4. Streets and Spaces: Do the streets and public spaces create an attractive place that is easy to navigate?

	9 responses in total – Average Score of 4.2										
Score of 1	Score of 2	Score of 3	Score of 4	Score of 5	Score of 6	Score of 7	No				
							response				
0	1	2	2	2	2	0	0				

## Q5. Natural Space: Can I experience good quality green spaces?

	9 responses in total – Average Score of 4.9									
Score of 1	Score of 2	Score of 3	Score of 4	Score of 5	Score of 6	Score of 7	No			
							response			
0	0	2	1	3	2	1	0			
responses	responses	responses	responses	responses	responses	responses	responses			

### Comments

A lot of what we had is now being used up for overspill housing. Many trees have been removed &
very little new appear to have been planted. Wildlife has suffered too.
Living in Argyll I feel we are lucky to have this on our doorstep.
Losing natural space in Dunbeg because of house building

not while there is a major housebuilding development going on

Q6. Play and Recreation: Can I access a range of places for play and recreation?

9 responses in total – Average Score of 4.0

Q7. Facilities and Amenities: Does my place have the things I need to live and enjoy life? This could include shops, schools, libraries, health services or places to eat and drink.

	9 responses in total – Average Score of 3.3										
Score of 1	Score of 2	Score of 3	Score of 4	Score of 5	Score of 6	Score of 7	No				
							response				
0	4	1	1	3	0	0	0				
responses	responses	responses	responses	responses	responses	responses	responses				

#### Comments

### Bins not emptied often enough

I think a lot more could be done to encourage people to live healthier more active lifestyles. From support for third sector organisations who play a vital role in encouraging and maintaining health behaviours to dedicated space for leisure and sports facilities etc. - Atlantis is at capacity of what it can offer.

one small general store

One small shop & an expensive garage shop. No Post Office or banking facilities. No local pub. No GP surgery. One restaurant juBT1d restBT1dp &lic(aro.5 (t)-2.9 (o)-)13.1 (e)8 457.8 rb (j)-1.1 (u)2.3 or 6 (v)-2.1ng.6 (r 6)

Q8. Work and Local Economy: Is there an active local economy with good-

## Q10. Social Contact: Is there a range of spaces and opportunities to meet people?

	9 responses in total – Average Score of 4.1										
Score of 1	Score of 2	Score of 3	Score of 4	Score of 5	Score of 6	Score of 7	No				
							response				
0	2	1	2	2	2	0	0				
responses	responses	responses	responses	responses	responses	responses	responses				

### Comments

I generally come into Oban to meet up with people. There are good places to have informal social contact - not great for finding space however for groups for work. The hospitality is something I think could be improved - flexibility to serve meals later, welcome tour 4.6 (e) -33(t) -yQ3 Tw 0.2 (c) -4.9 (o) -9.6 (u) -0.2 (c) -9.6 (u) -

## Q11. Identity and Belonging: Does this place have a positive identity and do I feel I belong?

n7(s)-4.3 (p)-0.8 (o)-9 n7(s)-4.3 (p)-0.8 (o)-9

	9 responses in total – Average Score of 5.4										
Score of 1	Score of 2	Score of 3	Score of 4	Score of 5	Score of 6	Score of 7	No				
							response				
0	0	0	1	4	3	1	0				

responses responses responses

## Q12. Feeling Safe: Do I feel safe here?

## 9 responses in total – Average Score of 5.8

Score of 1 Score of 2 Score of 3 Score of 4 Score of 5 Score of 6

### Q13. Care and Maintenance: Are buildings and spaces well cared for?

9 responses in total – Average Score of 4.2							
Score of 1	Score of 2	Score of 3	Score of 4	Score of 5	Score of 6	Score of 7	No
							response
1	1	1	1	2	3	0	0
responses	responses	responses	responses	responses	responses	responses	responses

### Comments

Big area for development. Recycling facilities etc. are pretty poor, and bin collection doesn't seem to always run according to the diary schedule issued. Dog fouling is also an issue. Being a dog owner I do notice that I often have to carry the poo bag quite some distance before there is somewhere to dispose of it.

Very little publicly done these days. Some private houses are eyesores & there should be efforts to make the owners clean up their acts.

## Q14. Influence and Sense of Control: Do I feel able to take part in decisions and help change things for the better?

9 responses in total – Average Score of 4.1							
Score of 1	Score of 2	Score of 3	Score of 4	Score of 5	Score of 6	Score of 7	No
							response
0	2	0	3	3	1	0	0

responses responses

#### What actions could be taken to deal with these?

A village hall Traffic lights at the junction Lift the grass cuttings at least every second cut

Collaboration between housing associations / private sector to identify a way to support
affordable 3 bed houses in the area. Extension of the ganavan/Dunbeg cycle path out towards
Connel. Action re play park which is lying unused, and support for community drive re skate park

New school with a suitable access and parking facilities.

Roads need maintaining better. Parking could be solved with "Park & Ride" up to a point. More public transport Complete cycle path from Dunbeg to Connel. More shops, Post Office, banking facilities

Produced by the Argyll and Bute Community Planning Partnership, January 2020 – based upon the Place Standard Consultation Engagement which took place between May and October 2019.

Please contact <a href="mailto:cppadmin@argyll-bute.gov.uk">cppadmin@argyll-bute.gov.uk</a> for further information.



#### Icon Credits:

Moving Around, Public Transport, Streets and Spaces, Natural Space, Work and Local Economy, Social Contact, Identity and Belonging, Feeling Safe, Care and Maintenance and Influence and Sense of Control: Icons made by Freepik from <a href="https://www.flaticon.com">www.flaticon.com</a>

Traffic and Parking, Housing and Community: Icons made by Smashicons from <a href="www.flaticon.com">www.flaticon.com</a>

Play and Recreation: Icon made by Monkik from www.flaticon.com

Facilities and Amenities: Icon made by Vectors Market from www.flaticon.com